

# Huntsville Creek Coldwater Heritage Plan


Culvert Assessments 07-09-2020




- GPS: Lat: 41.29250, Long: -75.90944
- Crossing Code: xy4129237875909603
- Town/County: Luzerne Borough (Luzerne County), PA
- Road: Route 309
- Location Description: Downstream of Dallas Area Municipal Authority
















- GPS: Lat: 41.29317, Long: -75.91206
- Crossing Code: xy4129260875913131
- Town/County: Kingston Township (Luzerne County), PA
- Road: Route 309
- Location Description: Large double culvert at West Side of DAMA's property, below road leading towards 309











- GPS: Lat: 41.29417, Long: -75.91056
- Crossing Code: xy4129408875910679
- Road: D.A.M.A. Parking Lot
- Town/County: Kingston Township (Luzerne County), PA
- Location Description: Small Culvert running below DAMA parking lot,
  between Back Mountain Trail Bridge and Toby Creek. Outlet cascades
  directly into Toby Creek.









- GPS: Lat: 41.29417, Long: -75.91056
- Crossing Code: xy4129439675910729
- Road: Back Mountain Trail
- Town/County: Kingston Township (Luzerne County), PA
- Location Description: Wooden Topped bridge on Back
  - Mountain Trail, behind Dallas Area Municipal Authority














- GPS: Lat: 41.30583, Long: -75.91083
- Crossing Code: xy4130542075910959
- Town/County: Kingston Township (Luzerne County), PA
- Road: Bunker Hill Highwoods Rd
- Location Description: Small Culvert running below Highwoods Road, at turn from Bunker Hill Rd.









- GPS: Lat: 41.30611, Long: -75.91083
- Crossing Code: xy4130568775910868
- Town/County: Kingston Township (Luzerne County), PA
- Road: Bunker Hill Rd
- Location Description: Small Culvert before Highwoods Rd as moving south








- GPS: Lat: 41.29750, Long: -75.92556
- Crossing Code: xy4129734375925717
- Town/County: Kingston Township (Luzerne County), PA
- Road: Hillside Rd
- Location Description: Bridge Crossing at Start of Hillside Rd, near
  - Konopinski's tractor store











- GPS: Lat: 41.30111, Long: -75.92778
- Crossing Code: xy4130129575927576
- Road: Route 309
- Location Description: Bridge below Carverton Rd. First bridge after

Trucksville Fire Department







