
# Huntsville Creek Coldwater Heritage Plan


#### Culvert Assessments 07-02-2020




- GPS: Lat: 41.29806, Long: -75.93694
- Crossing Code: xy4129815375936747
- Town/County: Kingston Township (Luzerne County), PA
- Road: Church Rd
- Location Description: Curved section at the bottom of Church Rd














- GPS: Lat: 41.29806, Long: -75.93611
- Crossing Code: xy4129808475936014
- Town/County: Kingston Township (Luzerne County), PA
- Road: First trail east of church rd on Hillside Farms property
- Location Description: Dirt trail next to Hillside Administration Building














- GPS: Lat: 41.29833, Long: -75.93556
- Crossing Code: xy4129817375935742
- Town/County: Kingston Township (Luzerne County), PA
- Road: First trail east of administration building on Hillside Farms Property
- Location Description: Wooden bridge at goat enclosure
















- GPS: Lat: 41.29861, Long: -75.93528
- Crossing Code: xy4129842575935602
- Town/County: Kingston Township (Luzerne County), PA
- Road: Second wood bridge east of administration building
- Location Description: Wooden bridge next to peacock enclosure







- GPS: Lat: 41.29889, Long: -75.93472
- Crossing Code: xy4129888275934782
- Town/County: Kingston (Luzerne 2TWP), PA
- Road: Path to old Mercantile building
- Location Description: Stone channel outside old mercantile building











- GPS: Lat: 41.29889, Long: -75.93444
- Crossing Code: xy4129894675934394
- Town/County: Kingston Township (Luzerne County), PA
- Road: Cement bridge outside old greenhouse
- Location Description: Next to old greenhouse. Before small duck pond








- GPS: Lat: 41.29917, Long: -75.93389
- Crossing Code: xy4129911475934056
- Town/County: Kingston Township (Luzerne County), PA
- Road: Path to Huntsville Creek on Hillside property
- Location Description: East end of small duck pond and dam. In between greenhouses.










- GPS: Lat: 41.29917, Long: -75.93389
- Crossing Code: xy4129920675933847
- Town/County: Kingston Township (Luzerne County), PA
- Road: Second stone bridge east of greenhouses
- Location Description: Overgrown stone bridge next to overgrown greenhouse







- GPS: Lat: 41.29917, Long: -75.93306
- Crossing Code: xy4129924975933285
- Town/County: Kingston Township (Luzerne County), PA
- Road: Path along Huntsville Creek on Hillside property
- Location Description: Dirt path at northwestern facing wooden bench.



