Huntsville Creek Coldwater Heritage Plan

Culvert Assessments 07-01-2020



- GPS: Lat: 41.29833, Long: -75.93361
- Crossing Code: xy4129853575933780
- Town/County: Kingston Township (Luzerne County), PA
- Road: Hillside Rd
- Location Description: Hillside road bridge passing through the The

Lands at Hillside Farms property.




















- GPS: Lat: 41.32556, Long: -75.97944
- Crossing Code: xy4132543575979864
- Town/County: Dallas Township (Luzerne County), PA
- Road: Reservoir Rd
- Location Description: Northeast end of Huntsville Reservoir, accessible by road.















- GPS: Lat: 41.29722, Long: -75.93611
- Crossing Code: xy4129714375936244
- Town/County: Kingston Township (Luzerne County), PA
- Road: Hillside Rd.
- Location Description: Large concrete dam behind Hillside Farms horse barn




















- GPS: Lat: 41.29722, Long: -75.93639
- Crossing Code: xy4129716375936212
- Town/County: Kingston Township (Luzerne COunty, PA
- Road: Driveway next to horse barn, off Hillside Rd
- Location Description: Steel and concrete bridge behind horse barn at Hillside Farms.













